Westhoughton North & Hunger Hill ward

Area map



Population **13,200**

people

296,000 people in Bolton Rounded to the nearest 100 people

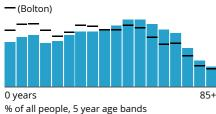
Number of households **5,800**

households

118,800 households in Bolton Rounded to the nearest 100 households

Age profile

Westhoughton North & Hunger Hill ward



Sex

Westhoughton North & Hunger Hill ward (Bolton)

Female 50.5% (50.7%)

Male **49.5%** (49.3%)

% of all people

Legal partnership status

Westhoughton North & Hunger Hill ward (Bolton)

Never married and never registered a civil partnership **32.8%** (36.6%)

Married or in a registered civil partnership **48.0%** (45.6%)

Separated, but still legally married or still legally in a civil partnership **2.0%** (2.4%)

Divorced or civil partnership dissolved **10.8%** (9.1%)

Widowed or surviving civil partnership partner **6.4%** (6.4%)

% of people aged 16 years and over

Length of residence in the UK

Westhoughton North & Hunger Hill ward

Born in the UK **94.6%** (83.1%)

10 years or more **3.5%** (9.2%)

5 years or more, but less than 10 years **0.8%** (3.0%)

2 years or more, but less than 5 years **0.6%** (2.7%)

Less than 2 years **0.5%** (1.9%)

% of all people

Country of birth

Westhoughton North & Hunger Hill ward

(Bolton)

Born in the UK **94.6%** (83.1%)

Born outside the UK **5.4%** (16.9%)

% of all people

Passports held

Westhoughton North & Hunger Hill ward (Bolton)

UK passport **86.1%** (77.6%)

Non-UK passport **3.0%** (8.6%)



% of all people

Household size

Westhoughton North & Hunger Hill ward (Bolton)

1 person in household **30.3%** (30.7%) 2 people in household **36.0%** (31.0%) 3 people in household **16.5%** (16.2%) 4 or more people in household **17.2%** (22.1%)

Westhoughton North & Hunger Hill ward

Asian, Asian British or Asian Welsh 4.2% (20.1%)

Black, Black British, Black Welsh, Caribbean or

Mixed or Multiple ethnic groups 2.0% (2.2%)

% of all households

Ethnic group

African 0.9% (3.8%)

White 92.3% (71.9%)

% of all people

Other ethnic group 0.6% (1.9%)

(Bolton)

Household composition

Westhoughton North & Hunger Hill ward (Bolton)

One person household 30.4% (30.7%)

Single family household 65.8% (63.5%)



National identity

Westhoughton North & Hunger Hill ward (Bolton)

One or more UK identity only **96.2%** (89.2%)

UK identity and non-UK identity 0.5% (1.3%)

Non-UK identity only 3.3% (9.5%)

% of all people

General health

Westhoughton North & Hunger Hill ward (Bolton)

Very good health **48.4%** (48.0%)

Good health 34.1% (32.7%)

Fair health **12.3%** (13.1%)

Bad health **3.9%** (4.7%) Very bad health **1.2%** (1.4%)

% of all people

Disability

Westhoughton North & Hunger Hill ward (Bolton)

Disabled under the Equality Act **17.3%** (18.1%)

Not disabled under the Equality Act **82.7%** (81.9%)

% of all people

Household deprivation

Westhoughton North & Hunger Hill ward (Bolton)

Household is not deprived in any dimension **52.0%** (43.2%)

Household is deprived in one dimension **32.0%** (34.1%)

Household is deprived in two dimensions **13.1%** (17.2%)

Household is deprived in three dimensions **2.7%** (5.3%)

Household is deprived in four dimensions **0.1%** (0.3%)

% of all households

Religion

Westhoughton North & Hunger Hill ward

(Bolton) No religion **27.4%** (25.8%)

Christian **63.8%** (47.0%)

Buddhist **0.3%** (0.2%)

Hindu **1.3%** (2.0%)

Jewish **0.1%** (0.1%)

Muslim **2.6%** (19.9%)

Sikh **0.1%** (0.1%)

Other religion 0.3% (0.3%)

Not answered **4.2%** (4.6%)

% of all people

Provision of unpaid care

Westhoughton North & Hunger Hill ward (Bolton)

Provides no unpaid care 90.1% (90.6%)

Provides 19 hours or less unpaid care a week **5.1%** (4.1%)

Provides 20 to 49 hours unpaid care a week **1.9%** (2.1%)

Provides 50 or more hours unpaid care a week **2.9%** (3.1%)

% of people aged five years and over

Proficiency in English

Westhoughton North & Hunger Hill ward (Bolton)

Main language is English (English or Welsh in Wales) **97.5%** (89.1%)

Can speak English very well **1.1%** (3.4%) Can speak English well **0.9%** (4.3%) Cannot speak English well **0.4%** (2.7%) Cannot speak English **0.1%** (0.5%)

% of people aged three years and over

Central heating

Westhoughton North & Hunger Hill ward (Bolton) Does not have central heating **1.4%** (1.5%)

Does have central heating **98.6%** (98.5%)

% of all households

Accommodation type

Westhoughton North & Hunger Hill ward (Bolton)

Whole house or bungalow 89.8% (86.6%)

Flat, maisonette or apartment **10.2%** (13.3%)

structure **0.0%** (0.1%)

% of all households

Number of bedrooms

Westhoughton North & Hunger Hill ward (Bolton)

1 bedroom **6.0%** (9.5%)

2 bedrooms **29.8%** (32.3%)

(-_...)

3 bedrooms **43.2%** (41.7%)

4 or more bedrooms **21.0%** (16.5%)

% of all households

Tenure of household

Westhoughton North & Hunger Hill ward (Bolton)

Owns outright 39.4% (33.2%)

Owns with a mortgage or loan or shared ownership **36.1%** (28.7%)

Social rented 8.6% (19.8%)

Private rented or lives rent free **15.9%** (18.2%)

% of all households

Second address indicator

Westhoughton North & Hunger Hill ward
(Bolton)

No second address 96.3% (96.6%)

Second address is in the UK **3.0%** (2.7%)

Second address is outside the UK **0.7%** (0.7%)

% of all households

Number of cars or vans

Westhoughton North & Hunger Hill ward (Bolton)

No cars or vans in household 14.6% (24.8%)

1 car or van in household **44.5%** (42.8%)

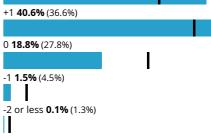
2 cars or vans in household 31.7% (25.2%)

3 or more cars or vans in household 9.2% (7.2%)

% of all households

Occupancy rating for bedrooms

Westhoughton North & Hunger Hill ward (Bolton) +2 or more **38.9%** (29.9%)



% of all households

Distance travelled to work

Westhoughton North & Hunger Hill ward (Bolton) Less than 10km **37.7%** (42.4%)

10km to less than 30km **16.2%** (15.9%)

30km and over **2.5%** (2.2%)

Works mainly from home **28.4%** (23.6%)

Other **15.3%** (16.0%)

% of people aged 16 years and over in employment

Method of travel to workplace

Westhoughton North & Hunger Hill ward (Bolton)

Work mainly at or from home **28.4%** (23.6%)

Underground, metro, light rail, tram 0.0% (0.1%)

Train **1.6%** (1.3%)

Bus, minibus or coach **2.0%** (3.8%)

Taxi **0.7%** (2.1%)

Motorcycle, scooter or moped **0.3%** (0.3%)

Driving a car or van **56.8%** (54.1%)

Passenger in a car or van 4.2% (5.4%)

Bicycle **0.7%** (0.8%)

On foot **4.5%** (7.4%)

Other method of travel to work **0.8%** (1.1%)

% of people aged 16 years and over in employment

Occupation

Westhoughton North & Hunger Hill ward (Bolton) 1. Managers, directors and senior officials 12.6% (10.6%) 2. Professional occupations 19.8% (16.9%) 3. Associate professional and technical occupations 14.3% (12.0%) 4. Administrative and secretarial occupations 11.0% (9.9%) 5. Skilled trades occupations 10.8% (10.1%) 6. Caring, leisure and other service occupations 8.6% (9.9%) 7. Sales and customer service occupations 7.7% (9.7%) 8. Process, plant and machine operatives 6.8% (9.2%)

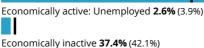
9. Elementary occupations **8.4%** (11.8%)

% of people aged 16 years and over in employment

Economic activity status

Westhoughton North & Hunger Hill ward (Bolton)

Economically active: In employment **60.1%** (54.0%)





% of people aged 16 years and over

Employment history

Westhoughton North & Hunger Hill ward

Not in employment: Worked in the last 12 months **11.0%** (10.9%)

Not in employment: Not worked in the last 12 months **69.1%** (55.7%)

Not in employment: Never worked **19.9%** (33.3%)

% of people aged 16 years and over not in employment

Socio-economic Classification (NS-SeC)

Westhoughton North & Hunger Hill ward (Bolton)

L1, L2 and L3: Higher managerial, administrative and professional occupations **12.4%** (9.3%)

L4, L5 and L6: Lower managerial, administrative and professional occupations **23.2%** (17.4%)

L7: Intermediate occupations 13.9% (12.0%)

L8 and L9: Small employers and own account workers **10.3%** (9.5%)

L10 and L11: Lower supervisory and technical occupations **5.8%** (5.2%)

L12: Semi-routine occupations **11.0%** (12.0%)

L13: Routine occupations **11.8%** (14.6%)

L14.1 and L14.2: Never worked and long-term unemployed **6.7%** (12.6%)

L15: Full-time students **4.9%** (7.3%)

% of people aged 16 years and over

Hours per week worked

Westhoughton North & Hunger Hill ward (Bolton)

Part-time: 15 hours or less worked **8.5%** (9.3%)

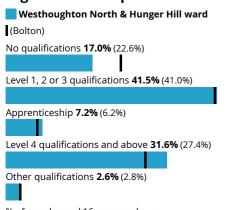
Part-time: 16 to 30 hours worked **19.0%** (22.1%)

Full-time: 31 to 48 hours worked 62.9% (60.4%)

Full-time: 49 or more hours worked **9.6%** (8.1%)

% of people aged 16 years and over in employment

Highest level of qualification



% of people aged 16 years and over

Source: Office for National Statistics - Census 2021

Schoolchildren and full-time students

Westhoughton North & Hunger Hill ward (Bolton) Student 17.1% (22.4%) Not a student 82.9% (77.6%)

% of people aged five years and over