Heaton, Lostock & Chew Moor ward

Area map



Population 14,400

people

296,000 people in Bolton Rounded to the nearest 100 people

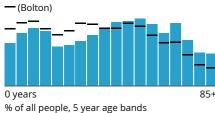
Number of households 5,700

households

118,800 households in Bolton Rounded to the nearest 100 households

Age profile

Heaton, Lostock & Chew Moor ward



Sex

Heaton, Lostock & Chew Moor ward (Bolton)

Female 51.2% (50.7%)

Male 48.8% (49.3%)

% of all people

Legal partnership status

Heaton, Lostock & Chew Moor ward (Bolton)

Never married and never registered a civil partnership **25.6%** (36.6%)

Married or in a registered civil partnership 57.9% (45.6%)

Separated, but still legally married or still legally in a civil partnership 1.6% (2.4%)

Divorced or civil partnership dissolved **7.0%** (9.1%)

Widowed or surviving civil partnership partner 7.9% (6.4%)

% of people aged 16 years and over

Length of residence in the UK

Heaton, Lostock & Chew Moor ward (Bolton)

Born in the UK 86.0% (83.1%)

10 years or more **10.7%** (9.2%)

5 years or more, but less than 10 years 1.3% (3.0%)

2 years or more, but less than 5 years 1.2% (2.7%)

Less than 2 years **0.9%** (1.9%)

% of all people

Country of birth

Heaton, Lostock & Chew Moor ward (Bolton)

Born in the UK 85.9% (83.1%)

Born outside the UK **14.1%** (16.9%)

% of all people

Passports held

Heaton, Lostock & Chew Moor ward (Bolton)

UK passport 88.9% (77.6%)

Non-UK passport 4.4% (8.6%)



No passport held 6.7% (13.8%)

% of all people

Household size

Heaton, Lostock & Chew Moor ward
(Bolton)

1 person in household **25.6%** (30.7%) 2 people in household **36.0%** (31.0%) 3 people in household **16.0%** (16.2%) 4 or more people in household **22.4%** (22.1%)

% of all households

Ethnic group

(Bolton)

26.0% (20.1%)

African 1.3% (3.8%)

White 69.0% (71.9%)

% of all people

Other ethnic group 1.4% (1.9%)

📕 Heaton, Lostock & Chew Moor ward

Black, Black British, Black Welsh, Caribbean or

Mixed or Multiple ethnic groups 2.4% (2.2%)

Asian, Asian British or Asian Welsh



Heaton, Lostock & Chew Moor ward (Bolton)

One person household **25.7%** (30.7%)

Single family household 69.1% (63.5%)

Other household types **5.2%** (5.8%)

% of all households

National identity

Heaton, Lostock & Chew Moor ward
(Bolton)

One or more UK identity only **93.5%** (89.2%)

UK identity and non-UK identity 2.0% (1.3%)

Non-UK identity only **4.5%** (9.5%)

% of all people

General health

Heaton, Lostock & Chew Moor ward

(Bolton)

Very good health **54.4%** (48.0%)

Good health 30.9% (32.7%)

Fair health **10.6%** (13.1%)

Bad health **2.9%** (4.7%) Very bad health **1.2%** (1.4%)

% of all people

Disability

Heaton, Lostock & Chew Moor ward (Bolton)

Disabled under the Equality Act **14.9%** (18.1%)

Not disabled under the Equality Act **85.1%** (81.9%)

% of all people

Household deprivation

Heaton, Lostock & Chew Moor ward (Bolton)

Household is not deprived in any dimension **59.0%** (43.2%)

Household is deprived in one dimension **31.0%** (34.1%)

Household is deprived in two dimensions **8.4%** (17.2%)

Household is deprived in three dimensions **1.6%** (5.3%)

Household is deprived in four dimensions **0.1%** (0.3%)

% of all households

Religion

Heaton, Lostock & Chew Moor ward (Bolton)

No religion 18.8% (25.8%)

Christian **51.1%** (47.0%)

Buddhist 0.2% (0.2%)

Hindu **5.5%** (2.0%)

Jewish **0.1%** (0.1%)

Muslim 18.8% (19.9%)

Sikh **0.2%** (0.1%)

Other religion 0.4% (0.3%)

Not answered **4.9%** (4.6%)

% of all people

Provision of unpaid care

Heaton, Lostock & Chew Moor ward (Bolton)

Provides no unpaid care 90.7% (90.6%)

Provides 19 hours or less unpaid care a week 5.2% (4.1%)

Provides 20 to 49 hours unpaid care a week **1.6%** (2.1%)

Provides 50 or more hours unpaid care a week **2.5%** (3.1%)

% of people aged five years and over

Proficiency in English

Heaton, Lostock & Chew Moor ward (Bolton)

Main language is English (English or Welsh in Wales) **93.9%** (89.1%)

Can speak English very well 2.9% (3.4%) Can speak English well 1.9% (4.3%) Cannot speak English well 1.2% (2.7%) Cannot speak English 0.2% (0.5%)

% of people aged three years and over

Central heating

Heaton, Lostock & Chew Moor ward (Bolton) Does not have central heating 0.9% (1.5%) Does have central heating 99.1% (98.5%)

% of all households

Accommodation type

Heaton, Lostock & Chew Moor ward (Bolton)

Whole house or bungalow 91.2% (86.6%)

Flat, maisonette or apartment 8.7% (13.3%) A caravan or other mobile or temporary structure 0.0% (0.1%)

% of all households

Number of bedrooms

Heaton, Lostock & Chew Moor ward (Bolton) 1 bedroom 3.2% (9.5%) 2 bedrooms 19.5% (32.3%) 3 bedrooms 33.2% (41.7%) 4 or more bedrooms 44.1% (16.5%)

Tenure of household

Heaton, Lostock & Chew Moor ward (Bolton)

Owns outright 51.5% (33.2%)

Owns with a mortgage or loan or shared ownership 34.3% (28.7%)

Social rented 3.3% (19.8%)

Private rented or lives rent free 10.9% (18.2%)

% of all households

Second address indicator

📕 Heaton, Lostock & Chew Moor ward (Bolton)

No second address 94.9% (96.6%)

Second address is in the UK 3.4% (2.7%)

Second address is outside the UK 1.7% (0.7%)

% of all households

Number of cars or vans

Heaton, Lostock & Chew Moor ward (Bolton)

No cars or vans in household 10.0% (24.8%)

1 car or van in household **38.9%** (42.8%)

2 cars or vans in household 38.0% (25.2%)

3 or more cars or vans in household 13.0% (7.2%)

% of all households

Occupancy rating for bedrooms

Heaton, Lostock & Chew Moor ward (Bolton) +2 or more 55.7% (29.9%) +1 29.8% (36.6%) 0 12.3% (27.8%) -1 **1.7%** (4.5%) -2 or less 0.5% (1.3%) % of all households

Distance travelled to work

Heaton, Lostock & Chew Moor ward (Bolton)

Less than 10km 34.8% (42.4%)

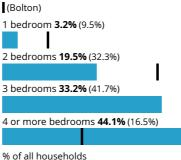
10km to less than 30km **16.8%** (15.9%)

30km and over 2.5% (2.2%)

Works mainly from home 35.6% (23.6%)

Other 10.3% (16.0%)

% of people aged 16 years and over in employment



Method of travel to workplace

Heaton, Lostock & Chew Moor ward (Bolton)

Work mainly at or from home **35.6%** (23.6%)

Underground, metro, light rail, tram **0.1%** (0.1%)

Train **1.4%** (1.3%)

Bus, minibus or coach **1.1%** (3.8%)

Taxi **1.0%** (2.1%)

Motorcycle, scooter or moped **0.3%** (0.3%)

Driving a car or van **52.7%** (54.1%)

Passenger in a car or van 3.3% (5.4%)

Bicycle **0.5%** (0.8%)

On foot **3.1%** (7.4%)

Other method of travel to work **1.0%** (1.1%)

% of people aged 16 years and over in employment

Occupation

Heaton, Lostock & Chew Moor ward (Bolton) 1. Managers, directors and senior officials 18.9% (10.6%)

2. Professional occupations **31.3%** (16.9%)

3. Associate professional and technical occupations **13.1%** (12.0%)

4. Administrative and secretarial occupations **9.9%** (9.9%)

5. Skilled trades occupations **5.3%** (10.1%)

6. Caring, leisure and other service occupations **5.5%** (9.9%)

7. Sales and customer service occupations **6.7%** (9.7%)

8. Process, plant and machine operatives **4.1%** (9.2%)

9. Elementary occupations **5.2%** (11.8%)

% of people aged 16 years and over in employment

Economic activity status

Heaton, Lostock & Chew Moor ward
(Bolton)

Economically active: In employment **54.7%** (54.0%)

Economically active: Unemployed **2.0%** (3.9%)

Economically inactive **43.2%** (42.1%)

% of people aged 16 years and over

Employment history

Heaton, Lostock & Chew Moor ward (Bolton)

Not in employment: Worked in the last 12 months **9.8%** (10.9%)



Not in employment: Not worked in the last 12 months **68.1%** (55.7%)

Not in employment: Never worked **22.1%** (33.3%)



% of people aged 16 years and over not in employment

Socio-economic Classification (NS-SeC)

Heaton, Lostock & Chew Moor ward (Bolton)

L1, L2 and L3: Higher managerial, administrative and professional occupations **21.9%** (9.3%)

L4, L5 and L6: Lower managerial, administrative and professional occupations **24.3%** (17.4%)

L7: Intermediate occupations **11.8%** (12.0%)

L8 and L9: Small employers and own account workers **11.0%** (9.5%)

L10 and L11: Lower supervisory and technical occupations **2.8%** (5.2%)

L12: Semi-routine occupations **7.9%** (12.0%)

L13: Routine occupations **6.4%** (14.6%)

L14.1 and L14.2: Never worked and long-term unemployed **7.0%** (12.6%)

L15: Full-time students **7.0%** (7.3%)

% of people aged 16 years and over

Hours per week worked

Heaton, Lostock & Chew Moor ward
(Bolton)

Part-time: 15 hours or less worked **10.5%** (9.3%)


Part-time: 16 to 30 hours worked **20.3%** (22.1%)

Full-time: 31 to 48 hours worked **57.1%** (60.4%)

Full-time: 49 or more hours worked **12.1%** (8.1%)

% of people aged 16 years and over in employment

Highest level of qualification



% of people aged 16 years and over

Source: Office for National Statistics - Census 2021

Schoolchildren and full-time students

Heaton, Lostock & Chew Moor ward (Bolton) Student 20.1% (22.4%) Not a student 79.9% (77.6%)

% of people aged five years and over